

**Acknowledgment and
Notice of Acknowledgment
of Acceptance of R.S. 2477
Right-of-Way Grant**

Ent 106950 Bk 128 Pg 196
Date: 16-JUN-2008 2:40PM
Fee: None
Filed By: RC
SHANE A. MILLETT, Recorder
PIUTE COUNTY CORPORATION

THE STATE OF UTAH BY: GOVERNOR OF THE STATE OF UTAH

TO ALL WHOM THESE PRESENTS SHALL COME, Greeting:

Know ye, This is an Acknowledgment and Notice of Acknowledgment made under Utah Code Sections 72-5-309 through 310 inclusive, that the grant of the United States of America of “the right of way for the construction of highways over public lands, not reserved for public uses” under United States Revised Statutes 2477 (43 U.S.C. Section 932 (repealed October 21, 1976, with proviso recognizing the validity of rights-of-way already established)) was accepted for and on behalf of the State of Utah and its political subdivision Piute County as it pertains to the highway located in Piute County known as WEST ANGLE ROAD; County Road Number: PCRD136; State Geographic Information Database (SGID) Road Identification Number: RD160136. Total road length is 5.1 miles more or less.

The reason for this Acknowledgment and Notice of Acknowledgment includes, but is not limited to, the fact that the road was constructed, mechanically, or by continuous use as a public highway for a period of at least ten years, over public lands not reserved for public uses, prior to the earlier of (a) the October 21, 1976 repeal of R.S. 2477 or (b) the date the servient estate was reserved for public uses.

This Acknowledgment and Notice of Acknowledgment applies only to the segments of the road that traverse land owned by the Bureau of Land Management, United States Department of the Interior, and does not apply to segments of the road that traverse land owned by any other person or entity. The State of Utah and its political subdivisions reserve the right to make further acknowledgments and notices of acknowledgment with regard to road segments that traverse land owned by other entities, including the United States of America, through one or more of its agencies.

A printed copy of a map showing the location of the road in said county is appended hereto as “Attachment 1,” a printed copy of representative photos of the road is appended hereto as “Attachment 2,” a printed copy of a description of the beginning and ending points of the entire road together with a list of Townships, Ranges and Sections that may be traversed by the road in said county is appended hereto as “Attachment 3,” and a printed copy of the Road Centerline Description Cover Page(s) is appended hereto as “Attachment 4.” The Appendices listed in “Attachment 4” that contain the actual road centerline descriptions are incorporated herein by reference. Affidavits provided by individuals familiar with the road are appended hereto as “Attachment 5.”

A printed copy of this Acknowledgment and Notice of Acknowledgment, together with its Attachments and Appendices, may be viewed and/or obtained at the office of the Utah State Archives.

An electronic copy of this Acknowledgment and Notice of Acknowledgment, together with its Attachments and Appendices, may be viewed and/or downloaded as read-only PDF (Portable Document Format) files via the


Internet at <http://recorded2477roads.utah.gov>.

The owner of the servient estate in the land underlying the road-segments subject to this Acknowledgment and Notice is believed to be the United States of America through one or more of its agencies. Any of such agencies or any other person with a servient ownership claim or a competing dominant estate right-of-way ownership claim, may file a petition in the State District Court for Salt Lake County for a decision regarding the correctness of this Acknowledgment. A claimant shall file a petition within sixty (60) days after receipt of this Notice.

In Witness Whereof, I, John Harja, the official designee of the Governor of the State of Utah, in conformity to the laws of the State (Utah Code Sections 72-5-308 through 310 inclusive), have caused this Acknowledgment and Notice of Acknowledgment to be made.

Signed by my hand in Salt Lake City, Utah, the 12th day of JUNE, 2008.

By the Governor's Designee



John Harja

CERTIFICATION

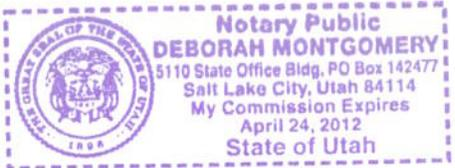
State of Utah)
 : ss
County of Salt Lake)

I hereby certify that the signer of the foregoing document, John Harja, is personally known by me, has made a voluntary signature and taken an oath stating that he is the official designee of the Governor of the State of Utah and is authorized to sign this document on the Governor's behalf pursuant to Utah Code Section 72-5-309. He further vouched that, based upon information and belief, the facts alleged therein are true.

Dated this 12 day of June, 2008.



Notary Public





Ent 106950 Bk 0128 Pg 0198

WEST ANGLE ROAD - Piute County
SGID RD_ID RD160136

Land Ownership Categories

- ◆ BLM
- ◆ Private
- ◆ SITLA, State Trust Land
- ◆ USFS, National Forest
- ◆ State Parks and Recreation
- ◆ Tribal, Indian Reservation
- ◆ NPS, National Park

Transportation Network

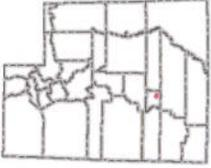
- WEST ANGLE ROAD
- Other Roads
- Title V, Issued Or Under Consideration By BLM Or County
- Photo Event Point
- Section = 1 Mile

Map prepared by the State of Utah
Automated Geographic Reference Center
Room 5130 State Office Building
Salt Lake City, Utah 84114
Jul 13, 2007





1:25,388
1 inch equals 0.4 miles



Map prepared by the State of Utah
Automated Geographic Reference Center
Room 5130 State Office Building
Salt Lake City, Utah 84114
Jul 13, 2007





EP160136017



EP160136018



EP160136019

EP000000000

EP000000000

EP000000000

WEST ANGLE ROAD - Piute County
SGID RD_ID RD160136

Map prepared by the State of Utah
Automated Geographic Reference Center
Room 5130 State Office Building
Salt Lake City, Utah 84114
July 31, 2007



Attachment 3

Beginning & Ending Points and Township, Range, and Section References For:

Popular Name: WEST ANGLE ROAD

County: Piute

County Road Number: PCRD136

State Geographic Information Database (SGID) Road Identification Number: RD160136.

Total Road Length: 5.1 miles more or less.

Beginning at a point on the road centerline located at 38 degrees 15 minutes 46.64 seconds North Latitude and -112 degrees 02 minutes 47.02 seconds West Longitude, which can be converted to mapping accuracy State Plane Utah South Zone NAD 83 feet coordinates of X = 1,483,533.0 feet and Y = 10,424,210.8 feet based on the US Survey Foot conversion.

Ending at a point on the road centerline located at 38 degrees 14 minutes 57.34 seconds North Latitude and -111 degrees 59 minutes 13.56 seconds West Longitude, which can be converted to mapping accuracy State Plane Utah South Zone NAD 83 feet coordinates of X = 1,500,531.4 feet and Y = 10,419,129.8 feet based on the US Survey Foot conversion.

This road may traverse:

Township 29 South Range 2 West, Section(s) 19,26,27,28,29,30, Salt Lake Base & Meridian
See Attachment 1 above for a cartographic depiction of the course of this road.

**Attachment 4
Road Centerline Description Cover Page(s)**

Popular Name: WEST ANGLE ROAD

County: Piute

County Road Number: PCRD136

State Geographic Information Database (SGID) Road Identification Number: RD160136.

Total Road Length: 5.1 miles more or less.

Centerline Descriptions Of Road-Segments That Cross Over Federally Owned Land, Derived From Global Positioning System Data And Cross-checked against USGS Digital Orthophoto Quadrangles Compiled By The Utah Automated Geographic Reference Center And Entered Into The State Geographic Information Database (SGID).

Road-Segments Listed by SGID Road Identification Number (RD ID)	Road-Segment Numbers	Believed Ownership Of Servient Estate	Approximate Segment Length	See Attached Appendix
RD160136	001	FS	2.5 Miles	†(pending)
RD160136	002	BLM	2.6 Miles	A
		Total Road Length	5.1	_____

* Indicates that a Title V permit will be requested, is in process, or has been issued.

† Indicates that road-segments crossing Forest Service land are under consideration by the state and county as of the date of this Acknowledgment and Notice of Acknowledgment.

Attachment 5

AFFIDAVIT OF ART NIELSEN

WEST ANGLE ROAD

PIUTE COUNTY, UTAH

ROAD NUMBER PCRD136

State of Utah)
 : ss.
County of Piute)

ART NIELSEN, being first duly sworn, deposes and states as follows:

1. I am an adult competent to testify about the matters set forth below based upon my personal knowledge. I currently reside in Piute County, Utah. I have lived in Piute County for 72 years. I was employed as the Road Supervisor for the Piute County Road Department from 1983 to 2000.

2. I have traveled and am familiar with a road in Piute County known as West Angle Road. I am also familiar with the land the road traverses. When I first used and observed the road in the early 1950s, it followed the same route as in 2007 when I last observed it. Attached is a Piute County map showing West Angle Road. To the best of my knowledge and based upon my use of and familiarity with this road and the land it traverses, the location and route of the road are correctly illustrated on the attached map.

3. I am informed that the County also identifies this road according to the road number listed above.

4. I have observed that the road has been open to the public for all to use, to come and go as they pleased, since at least as early as the early 1950s and continuing through 1976 to 2005. Throughout this time period I have observed travel on the road by various means, including trucks, recreational vehicles, and pickup trucks. Throughout this time period, the road has been used weekly for more than ten continuous years prior to 1976, and was used weekly in 2005. weekly.

5. Throughout the time period from the early 1950s to 2005, I have used the road myself for the following uses: hunting, prospecting for minerals, recreation and traveling in and through the area.

6. Throughout the time period described in the previous paragraph, I observed other vehicles from the general public using the road at various times for the uses described in the previous paragraph, plus the following uses: livestock operations and tourism.

7. It is also the reputation in the community that this road has been open to the public for all to use, to come and go as they pleased, since at least as early as the early 1900s and continuing through 1976 to the present, for the uses described in the previous paragraphs.


8. Prior to 1976, I observed the graded surface of the road.

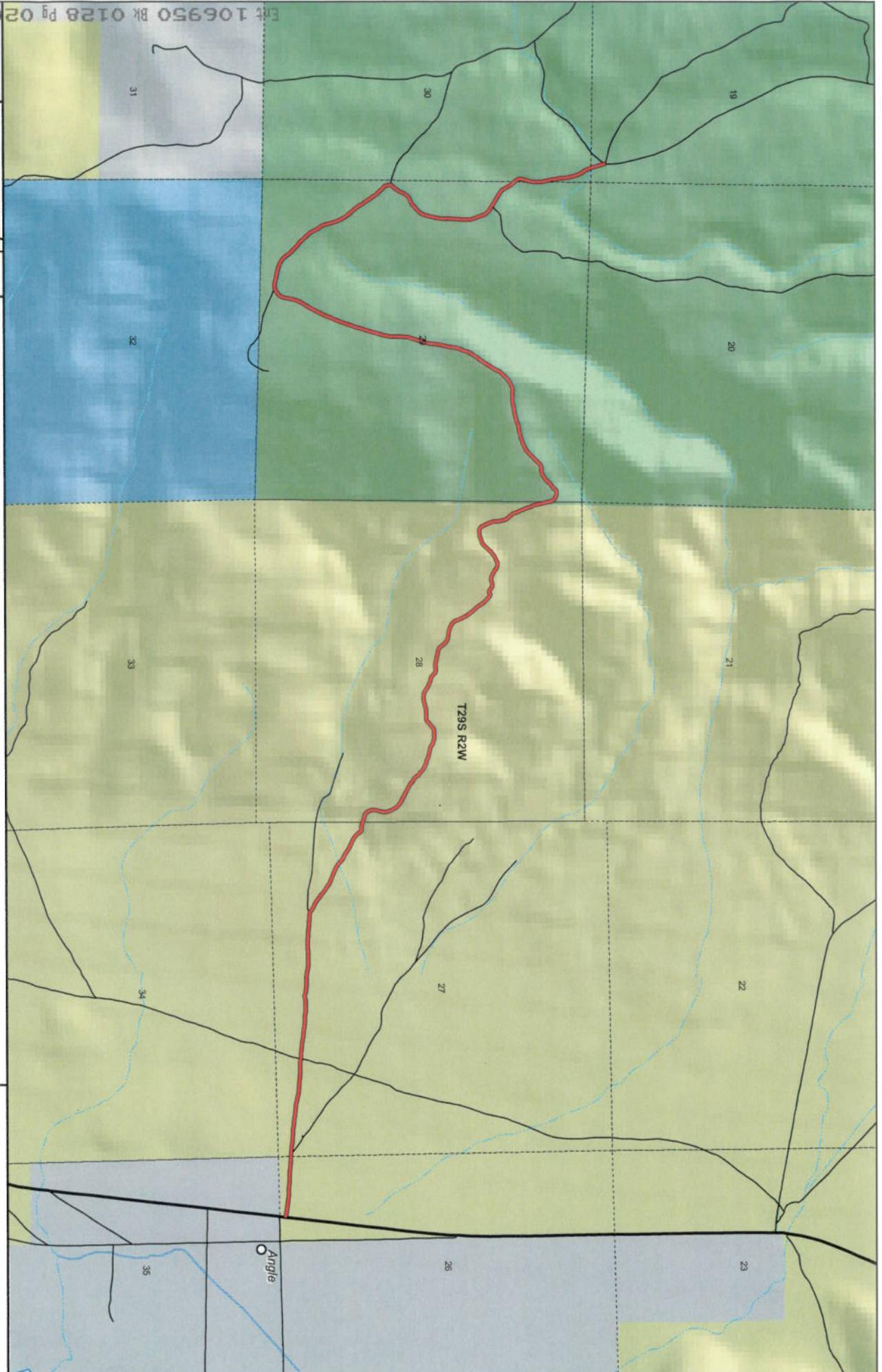
DATED this 13 day of April, 2007.


ART NIELSEN

SUBSCRIBED AND SWORN to before me this 13 day of April, 2007.


NOTARY PUBLIC





Ent 106950 BK 0128 Pg 0205

WEST ANGLE ROAD
County Unique - PCRDI36

- Land Ownership Categories**
- BLM
 - Private
 - SITLA, State Trust Land
 - USFS, National Forest
 - Wildlife Reserve
- Misc**
- City / Town
 - Municipalities
 - Section = 1 Mile
- Transportation Network**
- WEST ANGLE ROAD
 - State / U.S. Highway
 - Local Roads



Map prepared by the State of Utah
 Automated Geographic Reference Center
 Room 5130, 5th Floor
 Salt Lake City, Utah 84141
 April 04, 2007



1:25,388
 1 inch equals 0.4 miles



AFFIDAVIT OF AFTON BLOOD

WEST ANGLE ROAD

PIUTE COUNTY, UTAH

ROAD NUMBER PCRD136

State of Utah)
 : ss.
County of Piute)

AFTON BLOOD, being first duly sworn, deposes and states as follows:

1. I am an adult competent to testify about the matters set forth below based upon my personal knowledge. I currently reside in Piute County, Utah. I have lived in Piute County for 80 years.

2. I have traveled and am familiar with a road in Piute County known as West Angle Road. I am also familiar with the land the road traverses. When I first used and observed the road in the mid 1930s, it followed the same route as in 2006 when I last observed it. Attached is a Piute County map showing West Angle Road. To the best of my knowledge and based upon my use of and familiarity with this road and the land it traverses, the location and route of the road are correctly illustrated on the attached map.

3. I am informed that the County also identifies this road according to the road number listed above.

4. I have observed that the road has been open to the public for all to use, to come and go as they pleased, since at least as early as the mid 1930s and continuing through 1976 to 2006. Throughout this time period I have observed travel on the road by various means, including trucks, recreational vehicles, and pickup trucks. Throughout this time period, the road has been used weekly for more than ten continuous years prior to 1976, and was used weekly in 2006.

5. Throughout the time period from the mid 1930s to 2006, I have used the road

myself for the following uses: hunting, prospecting for minerals, livestock operations, wood gathering, recreation and traveling in and through the area.

6. Throughout the time period described in the previous paragraph, I observed other vehicles from the general public using the road at various times for the uses described in the previous paragraph, plus the following uses: government access and tourism.

7. It is also the reputation in the community that this road has been open to the public for all to use, to come and go as they pleased, since at least as early as the early 1900s and continuing through 1976 to the present, for the uses described in the previous paragraphs.

8. Prior to 1976, I observed graders performing maintenance and construction activities on the road.

DATED this 13 day of April, 2007.




AFTON BLOOD

SUBSCRIBED AND SWORN to before me this 13 day of April, 2007.



NOTARY PUBLIC






 1:25,388
 1 inch equals 0.4 miles


 Map prepared by the State of Utah
 Automated Geographic Reference Center
 Room 5139, State Office Building
 Salt Lake City, Utah 84114
 Apr 04, 2007

WEST ANGLE ROAD
County Unique - PCRD136

- Land Ownership Categories**
- BLM
 - Private
 - SITLA, State Trust Land
 - USFS, National Forest
 - Wildlife Reserve
- Misc**
- City / Town
 - Municipalities
 - Section = 1 Mile
- Transportation Network**
- WEST ANGLE ROAD
 - State / U.S. Highway
 - Local Roads



Appendix A to Attachment 4

Popular Name: WEST ANGLE ROAD

County: Piute

County Road Number: PCRD136

State Geographic Information Database (SGID) Road Identification Number: RD160136.

Road-Segment Number: 002

Road-Segment Length: 2.6 miles more or less.

Believed owner of the land underlying this road-segment is: Bureau of Land Management.

The following description is based upon the geographic coordinate system using the NAD83 Datum. The source is GPS mapping grade data as indicated in the metadata and/or the transportation data model of the State of Utah Geographic Information Database (SGID).

The road-segment itself is the monument that is identified by its physical presence on the land. The location of said physical presence is closely approximated by mapping grade Global Positioning System (GPS) data. Said data are checked against the corresponding gray-scale 1-meter Digital Orthophoto Quadrangles published by the United States Geological Survey (USGS) to verify a reasonable degree of accuracy. In circumstances where accurate satellite signal acquisition is not possible, such as deep, narrow canyons or under a canopy of dense foliage, or where very sharp curves in the road make accuracy questionable, such portions of the road were digitized from the corresponding gray-scale 1-meter Digital Orthophoto Quadrangles published by the United States Geological Survey (USGS).

This road-segment may traverse:

Township 29 South Range 2 West, Section(s) 26,27,28, Salt Lake Base & Meridian

The following description closely approximates the location of the centerline of the physical monument (WEST ANGLE ROAD)-- Segment 002 based on mapping grade Global Positioning System (GPS) data as defined above:

Beginning at a point on the road center line located at 38 degrees 15 minutes 36.67 seconds North Latitude and -112 degrees 01 minutes 38.06 seconds West Longitude, which can be converted to mapping accuracy State Plane Utah South Zone NAD 83 feet coordinates of X = 1,489,026.8 feet and Y = 10,423,170.6 feet; thence the following courses along the said road center line:

thence South 15 Degrees 03 Minutes 24 Seconds East	19.3 feet
thence South 14 Degrees 47 Minutes 00 Seconds East	10.5 feet
thence South 13 Degrees 01 Minutes 12 Seconds East	34.3 feet
thence South 24 Degrees 22 Minutes 43 Seconds East	37 feet
thence South 24 Degrees 11 Minutes 58 Seconds East	25.1 feet
thence South 15 Degrees 50 Minutes 13 Seconds East	18.4 feet
thence South 17 Degrees 35 Minutes 40 Seconds East	30.9 feet
thence South 17 Degrees 14 Minutes 26 Seconds East	31.6 feet
thence South 44 Degrees 02 Minutes 24 Seconds East	10.4 feet
thence South 20 Degrees 12 Minutes 30 Seconds East	36.6 feet
thence South 25 Degrees 05 Minutes 17 Seconds East	18.8 feet

thence South 17 Degrees 20 Minutes 35 Seconds East 38.1 feet
 thence South 29 Degrees 22 Minutes 03 Seconds East 30.4 feet
 thence South 22 Degrees 25 Minutes 21 Seconds East 34 feet
 thence South 17 Degrees 35 Minutes 40 Seconds East 30.9 feet
 thence South 26 Degrees 26 Minutes 08 Seconds East 38 feet
 thence South 36 Degrees 24 Minutes 40 Seconds East 19.5 feet
 thence South 41 Degrees 50 Minutes 41 Seconds East 15.3 feet
 thence South 42 Degrees 15 Minutes 15 Seconds East 30.4 feet
 thence South 39 Degrees 38 Minutes 08 Seconds East 39.9 feet
 thence South 28 Degrees 25 Minutes 09 Seconds East 32.7 feet
 thence South 25 Degrees 22 Minutes 14 Seconds East 27.9 feet
 thence South 25 Degrees 26 Minutes 45 Seconds East 29.4 feet
 thence South 13 Degrees 05 Minutes 30 Seconds East 32.6 feet
 thence South 05 Degrees 35 Minutes 39 Seconds East 39.2 feet
 thence South 00 Degrees 18 Minutes 47 Seconds East 43.3 feet
 thence South 08 Degrees 50 Minutes 37 Seconds East 53.1 feet
 thence South 19 Degrees 30 Minutes 22 Seconds East 54.9 feet
 thence South 25 Degrees 51 Minutes 37 Seconds East 57.8 feet
 thence South 25 Degrees 36 Minutes 52 Seconds East 59.9 feet
 thence South 29 Degrees 22 Minutes 03 Seconds East 43.9 feet
 thence South 60 Degrees 57 Minutes 19 Seconds East 42.2 feet
 thence South 89 Degrees 12 Minutes 40 Seconds East 51.2 feet
 thence North 82 Degrees 18 Minutes 47 Seconds East 56.3 feet
 thence North 71 Degrees 43 Minutes 31 Seconds East 62.8 feet
 thence North 65 Degrees 08 Minutes 27 Seconds East 45.8 feet
 thence North 60 Degrees 55 Minutes 32 Seconds East 49.8 feet
 thence North 40 Degrees 01 Minutes 30 Seconds East 54.2 feet
 thence North 41 Degrees 14 Minutes 01 Seconds East 53.9 feet
 thence North 43 Degrees 14 Minutes 51 Seconds East 46.2 feet
 thence North 48 Degrees 51 Minutes 26 Seconds East 44.7 feet
 thence North 55 Degrees 59 Minutes 48 Seconds East 45 feet
 thence North 60 Degrees 45 Minutes 04 Seconds East 46.1 feet
 thence North 60 Degrees 15 Minutes 34 Seconds East 44.1 feet
 thence North 65 Degrees 07 Minutes 11 Seconds East 37.9 feet
 thence North 87 Degrees 52 Minutes 41 Seconds East 31.2 feet
 thence South 71 Degrees 40 Minutes 42 Seconds East 29.8 feet
 thence South 61 Degrees 19 Minutes 01 Seconds East 31.1 feet
 thence South 55 Degrees 35 Minutes 02 Seconds East 35.1 feet
 thence South 56 Degrees 52 Minutes 23 Seconds East 41.7 feet
 thence South 60 Degrees 03 Minutes 23 Seconds East 41 feet
 thence South 68 Degrees 19 Minutes 50 Seconds East 38.6 feet
 thence South 80 Degrees 20 Minutes 07 Seconds East 36 feet
 thence North 77 Degrees 58 Minutes 10 Seconds East 45.2 feet
 thence North 68 Degrees 40 Minutes 48 Seconds East 43.9 feet
 thence South 88 Degrees 36 Minutes 42 Seconds East 33.2 feet
 thence South 53 Degrees 38 Minutes 50 Seconds East 36.8 feet
 thence South 48 Degrees 23 Minutes 04 Seconds East 47.6 feet
 thence South 80 Degrees 09 Minutes 03 Seconds East 35.3 feet
 thence North 58 Degrees 28 Minutes 06 Seconds East 38 feet

thence South 80 Degrees 23 Minutes 12 Seconds East 26.7 feet
 thence South 47 Degrees 39 Minutes 01 Seconds East 45.5 feet
 thence South 46 Degrees 12 Minutes 54 Seconds East 58.9 feet
 thence South 40 Degrees 39 Minutes 17 Seconds East 62.9 feet
 thence South 34 Degrees 15 Minutes 06 Seconds East 62.9 feet
 thence South 35 Degrees 42 Minutes 28 Seconds East 61.2 feet
 thence South 43 Degrees 35 Minutes 25 Seconds East 61.8 feet
 thence South 36 Degrees 34 Minutes 00 Seconds East 61 feet
 thence South 38 Degrees 32 Minutes 00 Seconds East 66.8 feet
 thence South 34 Degrees 06 Minutes 44 Seconds East 47.8 feet
 thence South 29 Degrees 42 Minutes 32 Seconds East 53.5 feet
 thence South 18 Degrees 05 Minutes 48 Seconds East 54.8 feet
 thence South 21 Degrees 09 Minutes 07 Seconds East 54.4 feet
 thence South 40 Degrees 04 Minutes 38 Seconds East 58.5 feet
 thence South 58 Degrees 44 Minutes 50 Seconds East 58.9 feet
 thence South 72 Degrees 57 Minutes 32 Seconds East 60.5 feet
 thence South 74 Degrees 04 Minutes 37 Seconds East 62.2 feet
 thence South 84 Degrees 10 Minutes 32 Seconds East 61.4 feet
 thence South 71 Degrees 46 Minutes 16 Seconds East 55.7 feet
 thence South 52 Degrees 20 Minutes 52 Seconds East 54.9 feet
 thence South 42 Degrees 25 Minutes 35 Seconds East 55.3 feet
 thence South 38 Degrees 44 Minutes 27 Seconds East 50.7 feet
 thence South 57 Degrees 23 Minutes 06 Seconds East 41.1 feet
 thence South 69 Degrees 39 Minutes 14 Seconds East 21.4 feet
 thence South 83 Degrees 28 Minutes 12 Seconds East 8.3 feet
 thence South 77 Degrees 47 Minutes 03 Seconds East 6.1 feet
 thence South 83 Degrees 43 Minutes 51 Seconds East 8.6 feet
 thence South 80 Degrees 00 Minutes 29 Seconds East 18.3 feet
 thence South 80 Degrees 51 Minutes 02 Seconds East 22 feet
 thence South 79 Degrees 51 Minutes 11 Seconds East 21.7 feet
 thence South 78 Degrees 09 Minutes 28 Seconds East 21.8 feet
 thence South 76 Degrees 30 Minutes 48 Seconds East 19.3 feet
 thence South 75 Degrees 03 Minutes 28 Seconds East 18.7 feet
 thence South 74 Degrees 44 Minutes 25 Seconds East 20.8 feet
 thence South 77 Degrees 35 Minutes 19 Seconds East 20.9 feet
 thence South 79 Degrees 00 Minutes 10 Seconds East 26.8 feet
 thence South 88 Degrees 30 Minutes 32 Seconds East 41.7 feet
 thence North 77 Degrees 33 Minutes 47 Seconds East 45.3 feet
 thence South 87 Degrees 00 Minutes 07 Seconds East 39.8 feet
 thence South 59 Degrees 30 Minutes 14 Seconds East 41.6 feet
 thence South 40 Degrees 47 Minutes 02 Seconds East 47 feet
 thence South 55 Degrees 55 Minutes 57 Seconds East 37.8 feet
 thence South 81 Degrees 53 Minutes 09 Seconds East 35.8 feet
 thence South 75 Degrees 12 Minutes 12 Seconds East 34 feet
 thence South 63 Degrees 44 Minutes 52 Seconds East 48.4 feet
 thence South 68 Degrees 42 Minutes 15 Seconds East 54.4 feet
 thence South 54 Degrees 09 Minutes 53 Seconds East 57.3 feet
 thence South 68 Degrees 00 Minutes 56 Seconds East 49.3 feet
 thence South 74 Degrees 11 Minutes 25 Seconds East 43.7 feet

thence North 88 Degrees 30 Minutes 06 Seconds East 47.6 feet
 thence North 79 Degrees 07 Minutes 54 Seconds East 53.7 feet
 thence North 75 Degrees 44 Minutes 28 Seconds East 50.4 feet
 thence North 74 Degrees 25 Minutes 54 Seconds East 56.1 feet
 thence North 80 Degrees 05 Minutes 38 Seconds East 47.3 feet
 thence North 84 Degrees 50 Minutes 34 Seconds East 19.4 feet
 thence South 86 Degrees 48 Minutes 33 Seconds East 16.1 feet
 thence North 87 Degrees 33 Minutes 57 Seconds East 17.7 feet
 thence North 88 Degrees 38 Minutes 43 Seconds East 18.1 feet
 thence South 87 Degrees 29 Minutes 50 Seconds East 20 feet
 thence South 89 Degrees 23 Minutes 20 Seconds East 20.3 feet
 thence North 85 Degrees 36 Minutes 05 Seconds East 18.4 feet
 thence North 65 Degrees 30 Minutes 28 Seconds East 17.6 feet
 thence North 68 Degrees 49 Minutes 57 Seconds East 14.7 feet
 thence North 36 Degrees 59 Minutes 27 Seconds East 17.3 feet
 thence North 49 Degrees 30 Minutes 28 Seconds East 19.3 feet
 thence North 49 Degrees 23 Minutes 41 Seconds East 19.8 feet
 thence North 50 Degrees 27 Minutes 40 Seconds East 20.8 feet
 thence North 49 Degrees 17 Minutes 13 Seconds East 20.3 feet
 thence North 48 Degrees 52 Minutes 19 Seconds East 19.1 feet
 thence North 49 Degrees 37 Minutes 34 Seconds East 18.9 feet
 thence North 61 Degrees 10 Minutes 32 Seconds East 30.3 feet
 thence North 75 Degrees 59 Minutes 28 Seconds East 40.2 feet
 thence North 88 Degrees 51 Minutes 24 Seconds East 45.3 feet
 thence South 88 Degrees 23 Minutes 15 Seconds East 39.1 feet
 thence South 89 Degrees 38 Minutes 20 Seconds East 27.9 feet
 thence South 76 Degrees 36 Minutes 21 Seconds East 13.8 feet
 thence South 71 Degrees 52 Minutes 40 Seconds East 15.6 feet
 thence South 72 Degrees 12 Minutes 33 Seconds East 18 feet
 thence South 73 Degrees 30 Minutes 52 Seconds East 18.2 feet
 thence South 75 Degrees 59 Minutes 24 Seconds East 15.9 feet
 thence South 71 Degrees 52 Minutes 40 Seconds East 15.6 feet
 thence South 44 Degrees 28 Minutes 57 Seconds East 16 feet
 thence South 51 Degrees 58 Minutes 46 Seconds East 18 feet
 thence South 66 Degrees 33 Minutes 48 Seconds East 17.9 feet
 thence South 73 Degrees 23 Minutes 07 Seconds East 15.8 feet
 thence South 75 Degrees 27 Minutes 15 Seconds East 16.6 feet
 thence South 77 Degrees 00 Minutes 51 Seconds East 18.5 feet
 thence South 73 Degrees 58 Minutes 36 Seconds East 19.8 feet
 thence South 81 Degrees 53 Minutes 09 Seconds East 17.9 feet
 thence South 79 Degrees 37 Minutes 40 Seconds East 17.7 feet
 thence South 80 Degrees 51 Minutes 02 Seconds East 16 feet
 thence South 72 Degrees 31 Minutes 44 Seconds East 18.3 feet
 thence South 75 Degrees 44 Minutes 19 Seconds East 17 feet
 thence South 77 Degrees 39 Minutes 37 Seconds East 16.5 feet
 thence South 65 Degrees 52 Minutes 08 Seconds East 15.9 feet
 thence South 66 Degrees 14 Minutes 14 Seconds East 16.9 feet
 thence South 67 Degrees 41 Minutes 35 Seconds East 17.1 feet
 thence South 71 Degrees 15 Minutes 18 Seconds East 19.1 feet

thence South 71 Degrees 52 Minutes 40 Seconds East 18.7 feet
 thence South 70 Degrees 08 Minutes 32 Seconds East 17.1 feet
 thence South 76 Degrees 00 Minutes 45 Seconds East 17.3 feet
 thence South 71 Degrees 52 Minutes 40 Seconds East 17.6 feet
 thence South 65 Degrees 06 Minutes 42 Seconds East 18.5 feet
 thence South 64 Degrees 14 Minutes 15 Seconds East 17.2 feet
 thence South 66 Degrees 14 Minutes 14 Seconds East 16.9 feet
 thence South 59 Degrees 41 Minutes 39 Seconds East 18.7 feet
 thence South 41 Degrees 51 Minutes 55 Seconds East 19.3 feet
 thence South 43 Degrees 14 Minutes 34 Seconds East 19.3 feet
 thence South 46 Degrees 00 Minutes 11 Seconds East 19.3 feet
 thence South 56 Degrees 21 Minutes 13 Seconds East 19.4 feet
 thence South 65 Degrees 03 Minutes 35 Seconds East 19.2 feet
 thence South 54 Degrees 46 Minutes 30 Seconds East 16.9 feet
 thence South 28 Degrees 27 Minutes 16 Seconds East 16 feet
 thence South 29 Degrees 14 Minutes 21 Seconds East 14.2 feet
 thence South 26 Degrees 15 Minutes 18 Seconds East 13.5 feet
 thence South 40 Degrees 46 Minutes 30 Seconds East 14.7 feet
 thence South 50 Degrees 12 Minutes 43 Seconds East 16.3 feet
 thence South 61 Degrees 15 Minutes 29 Seconds East 3.4 feet
 thence South 56 Degrees 01 Minutes 33 Seconds East 8.7 feet
 thence South 57 Degrees 00 Minutes 08 Seconds East 13.7 feet
 thence South 56 Degrees 53 Minutes 17 Seconds East 19.7 feet
 thence South 56 Degrees 20 Minutes 10 Seconds East 18.2 feet
 thence South 63 Degrees 44 Minutes 52 Seconds East 17.6 feet
 thence South 42 Degrees 31 Minutes 12 Seconds East 19.1 feet
 thence South 45 Degrees 18 Minutes 46 Seconds East 18.6 feet
 thence South 55 Degrees 02 Minutes 25 Seconds East 16.5 feet
 thence South 69 Degrees 27 Minutes 30 Seconds East 7.4 feet
 thence South 60 Degrees 03 Minutes 23 Seconds East 9.1 feet
 thence South 60 Degrees 27 Minutes 14 Seconds East 20.4 feet
 thence South 60 Degrees 14 Minutes 39 Seconds East 21.6 feet
 thence South 59 Degrees 12 Minutes 14 Seconds East 22.2 feet
 thence South 58 Degrees 55 Minutes 21 Seconds East 22.7 feet
 thence South 61 Degrees 50 Minutes 19 Seconds East 22 feet
 thence South 62 Degrees 57 Minutes 46 Seconds East 21.4 feet
 thence South 63 Degrees 22 Minutes 24 Seconds East 22.5 feet
 thence South 65 Degrees 56 Minutes 11 Seconds East 23.1 feet
 thence South 65 Degrees 17 Minutes 45 Seconds East 21.7 feet
 thence South 61 Degrees 20 Minutes 42 Seconds East 21 feet
 thence South 64 Degrees 31 Minutes 00 Seconds East 21.9 feet
 thence South 62 Degrees 59 Minutes 20 Seconds East 22.2 feet
 thence South 63 Degrees 21 Minutes 38 Seconds East 21.7 feet
 thence South 62 Degrees 14 Minutes 25 Seconds East 22.3 feet
 thence South 60 Degrees 21 Minutes 33 Seconds East 22.3 feet
 thence South 58 Degrees 35 Minutes 21 Seconds East 21.2 feet
 thence South 51 Degrees 05 Minutes 14 Seconds East 20.8 feet
 thence South 45 Degrees 18 Minutes 46 Seconds East 21.3 feet
 thence South 36 Degrees 04 Minutes 00 Seconds East 20.2 feet

thence South 35 Degrees 51 Minutes 02 Seconds East 19.8 feet
 thence South 36 Degrees 50 Minutes 30 Seconds East 22.1 feet
 thence South 31 Degrees 07 Minutes 43 Seconds East 21.8 feet
 thence South 29 Degrees 04 Minutes 50 Seconds East 19.1 feet
 thence South 24 Degrees 10 Minutes 23 Seconds East 18.7 feet
 thence South 23 Degrees 23 Minutes 52 Seconds East 21.8 feet
 thence South 18 Degrees 26 Minutes 05 Seconds East 19 feet
 thence South 14 Degrees 50 Minutes 50 Seconds East 18.3 feet
 thence South 13 Degrees 53 Minutes 00 Seconds East 19.6 feet
 thence South 07 Degrees 11 Minutes 40 Seconds East 19.2 feet
 thence South 03 Degrees 26 Minutes 06 Seconds East 18.1 feet
 thence South 03 Degrees 50 Minutes 48 Seconds West 18.1 feet
 thence South 12 Degrees 19 Minutes 13 Seconds West 19.5 feet
 thence South 18 Degrees 07 Minutes 19 Seconds West 18.7 feet
 thence South 14 Degrees 40 Minutes 55 Seconds West 19 feet
 thence South 16 Degrees 11 Minutes 29 Seconds West 18.5 feet
 thence South 11 Degrees 46 Minutes 54 Seconds West 18.8 feet
 thence South 16 Degrees 23 Minutes 10 Seconds West 20.6 feet
 thence South 06 Degrees 18 Minutes 02 Seconds West 22.8 feet
 thence South 00 Degrees 27 Minutes 03 Seconds West 24.6 feet
 thence South 08 Degrees 39 Minutes 24 Seconds East 24.9 feet
 thence South 19 Degrees 38 Minutes 09 Seconds East 26.8 feet
 thence South 26 Degrees 35 Minutes 13 Seconds East 28.9 feet
 thence South 32 Degrees 33 Minutes 19 Seconds East 25.2 feet
 thence South 42 Degrees 49 Minutes 24 Seconds East 21.4 feet
 thence South 54 Degrees 03 Minutes 32 Seconds East 18.3 feet
 thence South 62 Degrees 10 Minutes 16 Seconds East 16 feet
 thence South 74 Degrees 13 Minutes 19 Seconds East 17.8 feet
 thence South 82 Degrees 00 Minutes 56 Seconds East 15.9 feet
 thence South 78 Degrees 32 Minutes 40 Seconds East 16.1 feet
 thence South 67 Degrees 06 Minutes 51 Seconds East 17.5 feet
 thence South 82 Degrees 29 Minutes 51 Seconds East 16.9 feet
 thence South 74 Degrees 51 Minutes 06 Seconds East 16 feet
 thence South 75 Degrees 22 Minutes 53 Seconds East 15.3 feet
 thence South 71 Degrees 52 Minutes 40 Seconds East 1 feet
 thence South 62 Degrees 05 Minutes 43 Seconds East 15.3 feet
 thence South 53 Degrees 26 Minutes 34 Seconds East 16.4 feet
 thence South 83 Degrees 28 Minutes 12 Seconds East 16.5 feet
 thence South 86 Degrees 49 Minutes 24 Seconds East 27 feet
 thence South 89 Degrees 07 Minutes 54 Seconds East 31.8 feet
 thence South 86 Degrees 20 Minutes 53 Seconds East 33.2 feet
 thence South 51 Degrees 49 Minutes 18 Seconds East 34.8 feet
 thence South 37 Degrees 19 Minutes 40 Seconds East 51.8 feet
 thence South 40 Degrees 58 Minutes 50 Seconds East 30.7 feet
 thence South 51 Degrees 42 Minutes 51 Seconds East 47.9 feet
 thence South 58 Degrees 42 Minutes 19 Seconds East 55.1 feet
 thence South 63 Degrees 56 Minutes 15 Seconds East 44.3 feet
 thence South 67 Degrees 52 Minutes 12 Seconds East 16.3 feet
 thence South 68 Degrees 03 Minutes 49 Seconds East 15.6 feet

thence South 67 Degrees 48 Minutes 59 Seconds East 35.2 feet
 thence South 58 Degrees 42 Minutes 19 Seconds East 45.1 feet
 thence South 58 Degrees 33 Minutes 56 Seconds East 61.7 feet
 thence South 54 Degrees 21 Minutes 48 Seconds East 53.1 feet
 thence South 63 Degrees 55 Minutes 22 Seconds East 48 feet
 thence South 57 Degrees 59 Minutes 12 Seconds East 49.7 feet
 thence South 51 Degrees 47 Minutes 45 Seconds East 61.7 feet
 thence South 56 Degrees 32 Minutes 40 Seconds East 66.7 feet
 thence South 64 Degrees 18 Minutes 09 Seconds East 60.6 feet
 thence South 67 Degrees 00 Minutes 28 Seconds East 69.7 feet
 thence South 65 Degrees 07 Minutes 27 Seconds East 79.4 feet
 thence South 68 Degrees 07 Minutes 09 Seconds East 71.2 feet
 thence South 58 Degrees 43 Minutes 30 Seconds East 62 feet
 thence South 57 Degrees 45 Minutes 28 Seconds East 68.9 feet
 thence South 53 Degrees 23 Minutes 09 Seconds East 66.1 feet
 thence South 48 Degrees 02 Minutes 20 Seconds East 53.7 feet
 thence South 54 Degrees 03 Minutes 32 Seconds East 18.3 feet
 thence South 51 Degrees 59 Minutes 59 Seconds East 33.9 feet
 thence South 52 Degrees 19 Minutes 19 Seconds East 57 feet
 thence South 61 Degrees 22 Minutes 22 Seconds East 63.8 feet
 thence South 64 Degrees 55 Minutes 29 Seconds East 42.9 feet
 thence South 58 Degrees 14 Minutes 05 Seconds East 55 feet
 thence South 53 Degrees 26 Minutes 34 Seconds East 34.5 feet
 thence South 48 Degrees 48 Minutes 58 Seconds East 11.4 feet
 thence South 59 Degrees 20 Minutes 56 Seconds East 3.8 feet
 thence South 73 Degrees 12 Minutes 36 Seconds East 4.5 feet
 thence South 83 Degrees 53 Minutes 02 Seconds East 23.4 feet
 thence South 85 Degrees 38 Minutes 07 Seconds East 36.2 feet
 thence South 85 Degrees 54 Minutes 50 Seconds East 47.1 feet
 thence South 86 Degrees 55 Minutes 27 Seconds East 50 feet
 thence South 84 Degrees 27 Minutes 56 Seconds East 54.8 feet
 thence South 86 Degrees 22 Minutes 47 Seconds East 52.6 feet
 thence South 85 Degrees 42 Minutes 45 Seconds East 57.3 feet
 thence South 85 Degrees 17 Minutes 19 Seconds East 60 feet
 thence South 81 Degrees 59 Minutes 13 Seconds East 54.4 feet
 thence North 87 Degrees 11 Minutes 51 Seconds East 60.4 feet
 thence North 88 Degrees 25 Minutes 41 Seconds East 59.7 feet
 thence South 88 Degrees 04 Minutes 32 Seconds East 42 feet
 thence North 77 Degrees 35 Minutes 32 Seconds East 9.4 feet
 thence North 79 Degrees 22 Minutes 56 Seconds East 14.7 feet
 thence North 87 Degrees 11 Minutes 51 Seconds East 37.8 feet
 thence North 89 Degrees 21 Minutes 00 Seconds East 55.8 feet
 thence North 85 Degrees 57 Minutes 20 Seconds East 60.5 feet
 thence North 88 Degrees 58 Minutes 15 Seconds East 52.5 feet
 thence South 86 Degrees 16 Minutes 30 Seconds East 28 feet
 thence South 83 Degrees 11 Minutes 16 Seconds East 2.6 feet
 thence South 80 Degrees 06 Minutes 31 Seconds East 16.7 feet
 thence South 78 Degrees 22 Minutes 37 Seconds East 41.3 feet
 thence South 80 Degrees 27 Minutes 41 Seconds East 55.6 feet

thence South 83 Degrees 40 Minutes 03 Seconds East 68.1 feet
 thence South 87 Degrees 19 Minutes 34 Seconds East 75.6 feet
 thence North 88 Degrees 10 Minutes 47 Seconds East 62.4 feet
 thence South 84 Degrees 38 Minutes 00 Seconds East 59.7 feet
 thence South 83 Degrees 00 Minutes 50 Seconds East 67.2 feet
 thence South 71 Degrees 08 Minutes 58 Seconds East 49 feet
 thence North 79 Degrees 55 Minutes 07 Seconds East 90.9 feet
 thence North 89 Degrees 01 Minutes 06 Seconds East 84.3 feet
 thence South 89 Degrees 35 Minutes 26 Seconds East 78.1 feet
 thence South 84 Degrees 21 Minutes 20 Seconds East 75.9 feet
 thence South 86 Degrees 48 Minutes 33 Seconds East 80.6 feet
 thence South 85 Degrees 56 Minutes 57 Seconds East 82 feet
 thence South 81 Degrees 48 Minutes 51 Seconds East 86.6 feet
 thence South 83 Degrees 50 Minutes 34 Seconds East 96.1 feet
 thence South 82 Degrees 57 Minutes 06 Seconds East 69.2 feet
 thence South 79 Degrees 30 Minutes 07 Seconds East 66.5 feet
 thence South 85 Degrees 10 Minutes 02 Seconds East 69.5 feet
 thence South 86 Degrees 29 Minutes 55 Seconds East 54.3 feet
 thence South 85 Degrees 14 Minutes 36 Seconds East 40.9 feet
 thence South 86 Degrees 51 Minutes 34 Seconds East 38.1 feet
 thence South 83 Degrees 28 Minutes 11 Seconds East 8.3 feet
 thence South 82 Degrees 22 Minutes 09 Seconds East 14.2 feet
 thence South 85 Degrees 44 Minutes 19 Seconds East 41.2 feet
 thence South 88 Degrees 11 Minutes 29 Seconds East 53.2 feet
 thence North 89 Degrees 05 Minutes 14 Seconds East 62.7 feet
 thence South 87 Degrees 44 Minutes 10 Seconds East 65.7 feet
 thence South 84 Degrees 19 Minutes 07 Seconds East 66 feet
 thence South 85 Degrees 35 Minutes 25 Seconds East 75.7 feet
 thence South 86 Degrees 57 Minutes 33 Seconds East 84.2 feet
 thence South 83 Degrees 20 Minutes 23 Seconds East 91.9 feet
 thence South 76 Degrees 53 Minutes 35 Seconds East 96.2 feet
 thence South 77 Degrees 28 Minutes 19 Seconds East 91.6 feet
 thence South 87 Degrees 51 Minutes 56 Seconds East 76.9 feet
 thence South 86 Degrees 08 Minutes 23 Seconds East 76.7 feet
 thence South 80 Degrees 31 Minutes 22 Seconds East 84.9 feet
 thence South 82 Degrees 32 Minutes 51 Seconds East 87.4 feet
 thence South 81 Degrees 15 Minutes 04 Seconds East 77.1 feet
 thence South 88 Degrees 33 Minutes 33 Seconds East 64.4 feet
 thence South 89 Degrees 07 Minutes 09 Seconds East 78.8 feet
 thence South 85 Degrees 47 Minutes 55 Seconds East 62.5 feet
 thence South 81 Degrees 21 Minutes 28 Seconds East 54.8 feet
 thence South 83 Degrees 18 Minutes 41 Seconds East 75.4 feet
 thence South 83 Degrees 02 Minutes 33 Seconds East 80.4 feet
 thence South 89 Degrees 24 Minutes 12 Seconds East 20.7 feet
 thence South 89 Degrees 40 Minutes 08 Seconds East 58.4 feet
 thence South 87 Degrees 34 Minutes 32 Seconds East 82.5 feet
 thence South 84 Degrees 30 Minutes 56 Seconds East 65 feet
 thence South 85 Degrees 01 Minutes 43 Seconds East 57 feet
 thence South 89 Degrees 29 Minutes 11 Seconds East 68.3 feet

thence North 89 Degrees 09 Minutes 24 Seconds East 70.9 feet
thence South 82 Degrees 51 Minutes 20 Seconds East 63.2 feet
thence South 81 Degrees 06 Minutes 44 Seconds East 47.2 feet
thence South 89 Degrees 04 Minutes 50 Seconds East 30.5 feet
thence North 89 Degrees 00 Minutes 47 Seconds East 27.9 feet
thence South 88 Degrees 06 Minutes 36 Seconds East 25.6 feet
thence South 88 Degrees 18 Minutes 11 Seconds East 37.4 feet
thence South 83 Degrees 20 Minutes 57 Seconds East 43.3 feet
thence South 83 Degrees 01 Minutes 25 Seconds East 56.9 feet
thence South 82 Degrees 32 Minutes 00 Seconds East 60.6 feet
thence South 82 Degrees 05 Minutes 09 Seconds East 55 feet
thence South 80 Degrees 00 Minutes 28 Seconds East 25.7 feet
thence South 80 Degrees 21 Minutes 43 Seconds East 19 feet
thence South 80 Degrees 25 Minutes 28 Seconds East 36.3 feet
thence South 79 Degrees 45 Minutes 39 Seconds East 34.1 feet
thence South 78 Degrees 37 Minutes 23 Seconds East 19.4 feet more or less to **the ending**

point at: 38 degrees 14 minutes 57.34 seconds North Latitude and -111 degrees 59 minutes 13.56 seconds West Longitude, which can be converted to mapping accuracy State Plane Utah South Zone NAD 83 feet coordinates of X = 1,500,531.4 feet and Y = 10,419,129.8 feet.